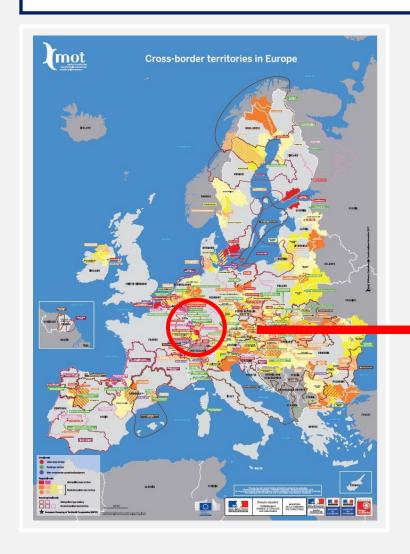


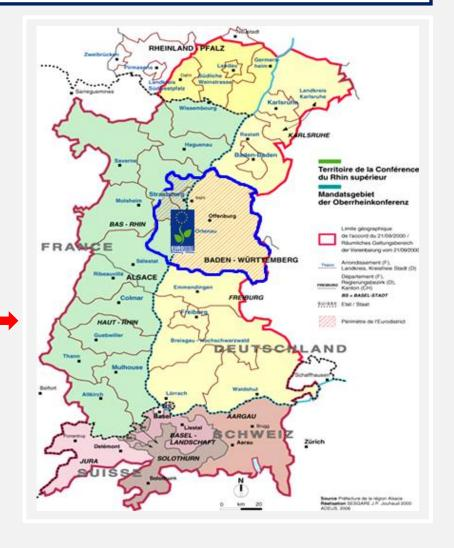
# THE EURODISTRICT STRASBOURG-ORTENAU

An example of a cross-border functional area



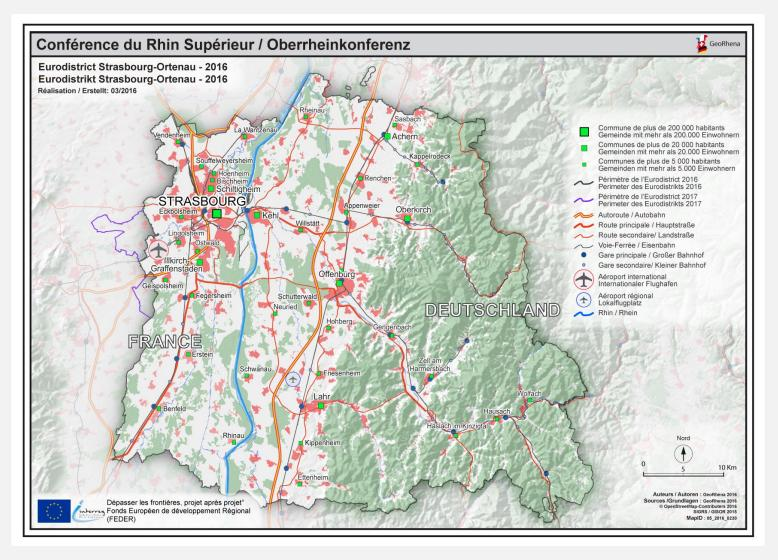
# CROSS-BORDER FUNCTIONAL AREA (CBFA) AT THE FRENCH-GERMAN BORDER







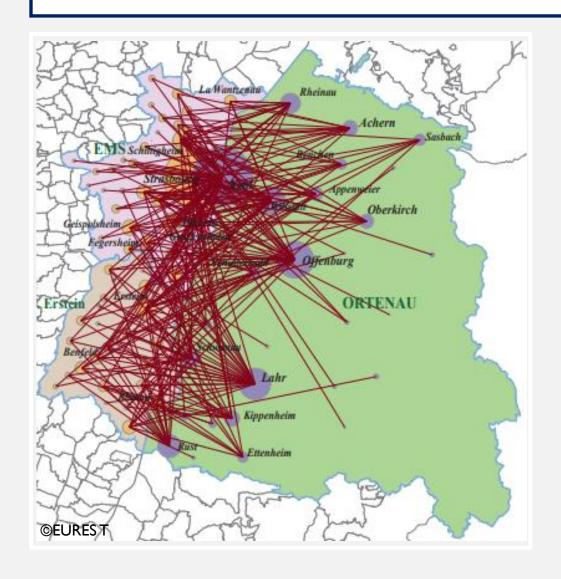
### TERRITORY OF MULTIDIMENSIONAL LINKAGES



- 112 municipalities
- 2473 km<sup>2</sup>
- 980 000 inhabitants



### TERRITORY OF MULTIDIMENSIONAL LINKAGES



- Political cooperation of EGTC
- Important cross-border commuter flows



Experiment new forms of cross-border cooperation (overcome obstacles, create synergies)



Eurodistrict as a "European laboratory"



Improve and facilitate citizens' daily life



**Creating cross-border encounters** 





# **CHALLENGES**





# CBFA – PROXIMITY TO BORDER

- Geographical and perceived proximity between neighbouring cities success factor for cooperation (Strasbourg & Kehl)
- Cross-border functional areas can be even smaller than cross-border entities (Euroregions, EGTCs etc.)





### CBFA – LOCAL DECISION-MAKING POWER

 Decision-making power needed at the local level as success criteria for cross-border partnerships

"Micro" challenges

- Will to cooperate
- Find adequate cross-border partners
- Communication
- Funding
- Comparable data



tools & politics at local level as solution



## CBFA – LEGAL FRAMEWORK IS KEY

 National borders remain barrier to cross-border cooperation in FA

- Tools & funding & channels for direct dialogue between sub-national and European level
- Legal framework applicable at local level for facilitating bottom-up cross-border integration









Fabrikstraße 12, D-77694 Kehl

Tel: +49 (0) 7851-899 7510

info@eurodistrict.eu

www.eurodistrict.eu

EurodistrictStrasbourgOrtenau

**Eurodistrict Strasbourg-Ortenau** 

eurodistrict